

SIGNIFICANT EXPLORATION TARGET ADJACENT TO APOLLO HILL

HIGHLIGHTS

Bob's Prospect – 7km East of Apollo Hill

- Significant Aircore (AC) results are defining a large, concealed gold target highlighting potential for a new gold system, 7km east of the Apollo Hill Mineral Resource of 35.9Mt @ 0.8g/t Au for 944,000 oz of gold¹ (Figure 2).
- Notable intersections include:
 - 32m @ 0.49g/t Au from 68m including 8m @ 1.41g/t Au from 84m AHAC0349
 - 44m @ 0.28g/t Au from 84m including 12m @ 0.73g/t Au from 108m and including 4m @ 1.37g/t Au from 116m AHAC0389
 - 28m @ 0.28g/t Au from 64m including 8m @ 0.53g/t Au from 64m and including 4m @ 0.52g/t Au from 88m AHAC0372

* Results are derived from 4m composites and a resample program has been undertaken to highlight the grade distribution within these intersections – assays pending.

- Results complement previous intersections at the target including:
 - 5m @ 2.21g/t Au from 96m RDD01
 - 7m @ 1.17g/t Au from 63m CAC074
 - 2m @ 3g/t Au from 129m CRC003
- Intersections now highlight an under explored 3.5km long geological target on the eastern side of the Apollo Hill Structure, beneath relatively shallow cover (Figure 1).
- A 2,000m follow up Reverse Circulation (RC) drilling program is planned at Bob's Prospect in the coming weeks.



Plate 1 – Quartz veining and shearing - AHAC0372, metre 87– 88 with in 28m @ 0.28g/t Au from 64m, Bob's Prospect, 11 October 2021.

¹ Details of the Mineral Resource which currently stands at 35.9 Mt @ 0.8 g/t Au for 944,000 oz Au and a breakdown by category are presented in Table 1a (page 5 of this document) along with the associated Competent Persons statement and details of the ASX announcement that this information was originally published in.

Saturn Metals Limited (ASX:STN) ("**Saturn**", "**the Company**") is pleased to announce significant results from regional AC drilling at Bob's Prospect adjacent to its Apollo Hill deposit within its 100% owned Apollo Hill Gold Project, 60km south-east of Leonora in the Western Australian Goldfields.

This drilling is part of the Company's strategy to find complementary deposits to the Apollo Hill Mineral Resource, which was upgraded to 944,000 ounces on 28 January 2021¹.

Figure 1 shows a long cross-section of results which remain open at depth and down plunge. Where drill holes have penetrated the relatively thin cover sequence, results highlight a gold target of significant strike length with several areas showing promising grades and thicknesses.

Figure 2 shows a simplified plan view of the current mineralisation footprint across the Apollo Hill Gold Camp. The location of reported significant intersections are also highlighted.

Appendix 1 lists significant intersections received in the most recent batch of assays. Appendix 2 lists relevant hole details.

Saturn Managing Director, Ian Bamborough said: "Results at Bob's are showing a target of considerable extent, at a relatively early stage of exploration. We are excited by the Prospect's proximity to our Apollo Hill Mineral Resource, the exploration potential it highlights at the mine-camp scale, and to be following up with RC drilling in the coming weeks".

This announcement has been approved for release by the Saturn Metals Limited Board of Directors.

IAN BAMBOROUGH Managing Director

For further information please contact:

Ian Bamborough Managing Director Saturn Metals Limited +61 (0)8 6234 1114 info@saturnmetals.com.au



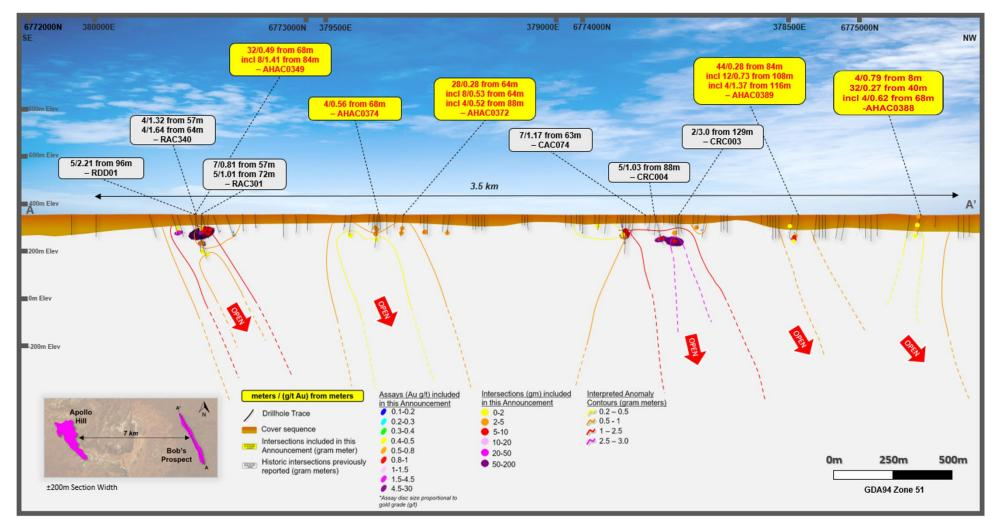


Figure 1 – Simplified geological long-cross section a-a1 of recent drill results.

^(a) This diagram contains exploration results and historic exploration results as originally reported in fuller context in Saturn Metals Limited's ASX Announcements as published on the Company's website. Saturn Metals Limited confirms that it is not aware of any new information or data that materially affects the information on results noted.



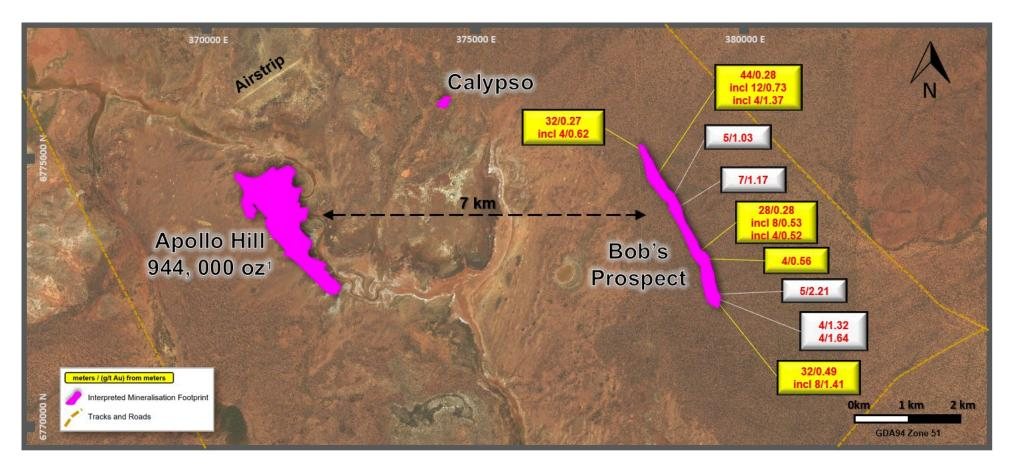


Figure 2 – Simplified plan view of the current mineralisation footprint across the Apollo Hill camp.

^(a) This diagram contains exploration results and historic exploration results as originally reported in fuller context in Saturn Metals Limited ASX Announcements as published on the Company's website. Saturn Metals Limited confirms that it is not aware of any new information or data that materially affects the information on results noted.



Competent Persons Statement – Resource:

¹The information for the Mineral Resource included in this report is extracted from the report entitled (Apollo Hill Gold Resource Upgraded To 944,000oz) created on 28 January 2021 and is available to view on the Saturn Metals Limited website. Saturn Metals Limited confirms that it is not aware of any new information or data that materially affects the information included in the original market announcement and, in the case of estimates of Mineral Resources or Ore Reserves, that all material assumptions and technical parameters underpinning the estimates in the relevant market announcement continue to apply and have not materially changed. Saturn Metals Ltd confirms that the form and context in which the Competent Person's findings are presented have not been materially modified from the original market announcement.

Table 1a* January 2021 Mineral Resource Statement; 0.4 g/t Au cut-off by oxidation domain within a 1.4 revenue factor pit shell to represent reasonable prospects for eventual economic extraction.

Grade late			Measured			Indicated			Inferred			MII Totai	
Lower Cut-off G (Au g/t)	Oxidation state	Tonnes (Mtonnes)	Au (g/t)	Au Metal (Kozs)	Tonnes (Mtonnes)	Au (g/t)	Au Metal (Kozs)	Tonnes (Mtonnes)	Au (g/t)	Au Metal (Kozs)	Tonnes (Mtonnes)	Au (g/t)	Au Metal (Kozs)
	Oxide	0	0	0	0.5	0.8	13	0.3	0.8	8	0.9	0.8	21
0.4	Transitional	0	0	0	3.4	0.8	91	0.8	0.8	21	4.3	0.8	112
0.4	Fresh	0	0	0	17.3	0.8	452	13.5	0.8	359	30.8	0.8	810
	Total	0	0	0	21.2	0.8	556	14.7	0.8	388	35.9	0.8	944

Preliminary Whittle pit optimizations using approximated regional mining and processing costs for multiple processing scenarios have been run on the resource model using a gold price of US\$1,700/oz to generate a range of pit shells and cut-off grades. A pit shell for a combined mill and heap leach scenario representing a revenue factor of 1.4 was selected as a nominal constraint within which to report the Apollo Hill Mineral Resource, thereby satisfying the JORC Code requirement for a Mineral Resource to have reasonable prospects for eventual economic extraction. Other relevant information is described in the JORC Code Table 1 as appropriate. A nominal 0.4 g/t Au lower cut-off grade was selected for all material types. There is no material depletion by mining within the model area. Estimation is by localised multiple indicator kriging for Apollo Hill zone and the Apollo Hill Hanging-wall zone; estimation of Ra and Tefnut zone used restricted ordinary kriging due to limited data. The model assumes a rotated 5 m by 12.5 m by 5 m RL Selective Mining Unit (SMU) for selective open pit mining. The final models are SMU models and incorporate internal dilution to the scale of the SMU. Technically the models do not account for mining related edge dilution and ore loss. These parameters should be considered during the mining study as being dependent on grade control, equipment and mining configurations including drilling and blasting. Classification is according to JORC Code Mineral Resource categories. Totals may vary due to rounded figures.

Competent Persons Statement – Exploration:

The information in this report that relates to exploration targets and exploration results is based on information compiled by Ian Bamborough, a Competent Person who is a Member of The Australian Institute of Geoscientists. Ian Bamborough is a fulltime employee and Director of the Company, in addition to being a shareholder in the Company. Ian Bamborough has sufficient experience that is relevant to the style of mineralisation and type of deposit under consideration and to the activity being undertaken to qualify as a Competent Person as defined in the 2012 Edition of the 'Australasian Code for Reporting of Exploration Results, Mineral Resources and Ore Reserves'. Ian Bamborough consents to the inclusion in the report of the matters based on his information in the form and context in which it appears.

^a This document contains exploration results and historic exploration results as originally reported in fuller context in Saturn Metals Limited ASX Announcements, Quarterly Reports and Prospectus - as published on the Company's website. Saturn Metals Limited confirms that it is not aware of any new information or data that materially affects the information on results noted.



Appendix 1:

Significant AC Drill Results (4m composite samples)

Hole Number	Down Hole Width (m)	Grade (g/t Au)	From (m)	
AHAC0347		No significant intercepts		
AHAC0348	8.0	0.31	72	
4114.000.40	32.0	0.49	68	
AHAC0349	8.0	1.41	84	
AHAC0350		No significant intercepts		
AHAC0351		No significant intercepts		
4114.00050	12.0	0.19	80	
AHAC0352	1.0	0.69	102	
AHAC0353	4.0	0.12	80	
AHAC0354	1.0	0.10	112	
AHAC0355		No significant intercepts		
AHAC0356	8.0	0.14	76	
AHAC0357	4.0	0.10	88	
AHAC0358		No significant intercepts		
AHAC0359	4.0	0.32	52	
AHAC0360		No significant intercepts		
AHAC0361		No significant intercepts		
AHAC0362		No significant intercepts		
AHAC0363		No significant intercepts		
4114.00004	4.0	0.11	60	
AHAC0364	5.0	0.14	68	
AHAC0365	4.0	0.10	88	
AHAC0366		NSI		
4114.00007	8.0	0.35	60	
AHAC0367	4.0	0.60	60	
AHAC0368	4.0	0.17	72	
AHAC0369		No significant intercepts		
4114 00270	4.0	0.21	76	
AHAC0370	4.0	0.66	88	
AHAC0371		No significant intercepts		
	28.0	0.28	64	
AHAC0372	Inc. 8.0	0.53	64	
	Inc. 4.0	0.52	88	
AHAC0373		No significant intercepts		
	4.0	0.56	68	
AHAC0374	8.0	0.31	88	
AHAC0375	4.0	0.17	52	
	4.0	0.18	76	
AHAC0376	8.0	0.22	100	
AHAC0377		No significant intercepts		
AHAC0378	No significant intercepts			
AHAC0379	No significant intercepts			
AHAC0380	8.0	0.15	124	



Significant AC Drill Results (4m composites) (Cont'd)

Hole Number	Down Hole Width (m)	Grade (g/t Au)	From (m)				
AHAC0381		No significant intercepts					
AHAC0382		No significant intercepts	i				
AHAC0383		No significant intercepts	5				
AHAC0384		No significant intercepts	;				
AHAC0385		No significant intercepts	i				
AHAC0386		No significant intercepts	;				
AHAC0387		No significant intercepts	i				
	12.0	0.39	0				
	Inc 4.0	0.79	8				
AHAC0388	32.0	0.27	40				
ATACU300	Inc. 4.0	0.59	40				
	4.0	0.62	68				
	8.0	0.24	96				
	4.0	0.16	4				
	4.0	0.28	28				
AHAC0389	44.0	0.28	84				
	Inc. 12.0	0.73	108				
	Inc. 4.0	1.37	116				
AHAC0390		No significant intercepts	;				
AHAC0391		No significant intercepts	i				
AHAC0392		No significant intercepts					
AHAC0393	4.0	0.23	32				
AHAC0394	No significant intercepts						
AHAC0395	No significant intercepts						
AHAC0396	No significant intercepts						
AHAC0397	No significant intercepts						
AHAC0398	No significant intercepts						
AHAC0399	No significant intercepts						



Appendix 2:

Completed and Reported AC Holes

Hole Number	Easting	Northing	RL (m)	Dip°	Azi°	Depth (m)
AHAC0347	379514	6772460	363	-60	270	57
AHAC0348	379616	6772460	361	-60	270	89
AHAC0349	379714	6772457	362	-60	270	103
AHAC0350	379841	6772423	386	-60	270	110
AHAC0351	379510	6772666	355	-60	270	84
AHAC0352	379613	6772665	356	-60	270	103
AHAC0353	379710	6772660	345	-60	270	87
AHAC0354	379811	6772662	361	-60	270	114
AHAC0355	379531	6772558	355	-60	270	67
AHAC0356	379735	6772558	355	-60	270	92
AHAC0357	379835	6772556	362	-60	270	107
AHAC0358	378898	6774043	352	-60	225	50
AHAC0359	378977	6774111	351	-60	225	73
AHAC0360	379042	6774185	355	-60	225	84
AHAC0361	378997	6774290	352	-60	225	90
AHAC0362	378819	6774105	350	-60	225	55
AHAC0363	378797	6774230	348	-60	225	51
AHAC0364	378880	6774301	346	-60	225	73
AHAC0365	378954	6774375	344	-60	225	96
AHAC0366	378692	6774403	353	-60	225	64
AHAC0367	378764	6774468	358	-60	225	73
AHAC0368	378830	6774538	360	-60	225	105
AHAC0369	379198	6773482	358	-60	225	80
AHAC0370	379269	6773550	353	-60	225	94
AHAC0371	379306	6773310	345	-60	225	63
AHAC0372	379359	6773380	360	-60	225	105
AHAC0373	379338	6773223	355	-60	225	84
AHAC0374	379407	6773282	359	-60	225	105
AHAC0375	379427	6773138	352	-60	225	72
AHAC0376	379501	6773212	357	-60	225	108
AHAC0377	379012	6772890	352	-60	225	61
AHAC0378	379160	6773036	351	-60	225	36
AHAC0379	379086	6772561	352	-60	270	54
AHAC0380	378542	6773834	349	-60	225	132
AHAC0381	378681	6773971	356	-60	225	107
AHAC0382	378176	6774309	352	-60	225	126
AHAC0383	378246	6774383	359	-60	225	109
AHAC0384	378319	6774454	359	-60	225	96
AHAC0385	377846	6774828	354	-60	225	129
AHAC0386	377985	6774969	355	-60	225	112
AHAC0387	378141	6775128	356	-60	225	110
AHAC0388	378282	6775264	349	-60	225	109
AHAC0389	378574	6774843	354	-60	225	129



Completed and Reported AC Holes (Cont'd)

Hole Number	Easting	Northing	RL (m)	Dip°	Azi°	Depth (m)
AHAC0390	378497	6774768	353	-60	225	109
AHAC0391	378423	6774840	354	-60	225	119
AHAC0392	378320	6774888	351	-60	225	112
AHAC0393	378388	6774959	350	-60	225	120
AHAC0394	360019	6775707	356	-60	220	11
AHAC0395	360151	6775859	374	-60	220	29
AHAC0396	360276	6776003	371	-60	220	22
AHAC0397	360430	6776172	370	-60	220	22
AHAC0398	370237	6773861	361	-60	225	93
AHAC0399	370386	6773915	360	-60	225	89

Appendix 3:

Saturn Metals Project Areas

Apollo Hill (29.15°S and 121.68°E) is located approximately 60km south-east of Leonora in the heart of WA's goldfields region (Figure 3). The deposit and the Apollo Hill project are 100% owned by Saturn and are surrounded by good infrastructure and several significant gold deposits. The Apollo Hill Project has the potential to become a large tonnage, simple metallurgy, low strip open pit mining operation.

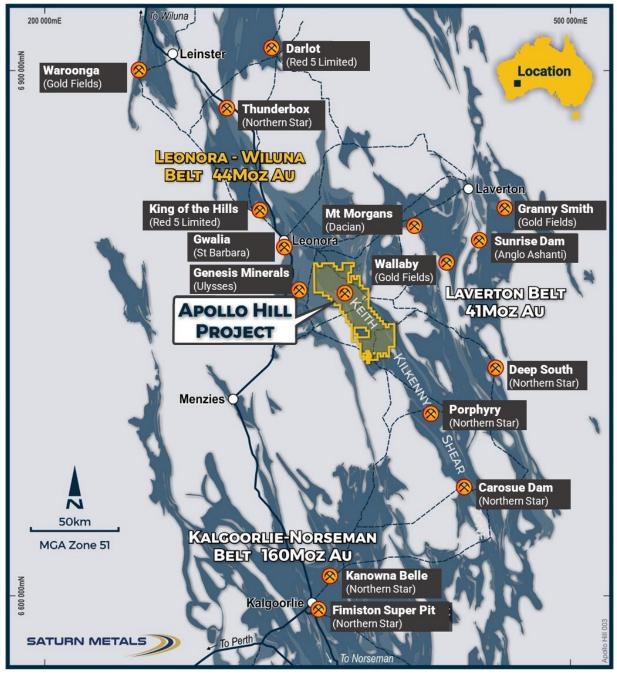


Figure 3 – Apollo Hill location, Saturn Metals' tenements and surrounding gold deposits, gold endowment and infrastructure.



In addition, Saturn has a second quality gold exploration project in Australia. The Company has an option to earn an 85% joint venture interest in the West Wyalong Project (Figure 4), which represents a high-grade vein opportunity on the highly gold prospective Gilmore suture within the famous Lachlan Fold belt of NSW.

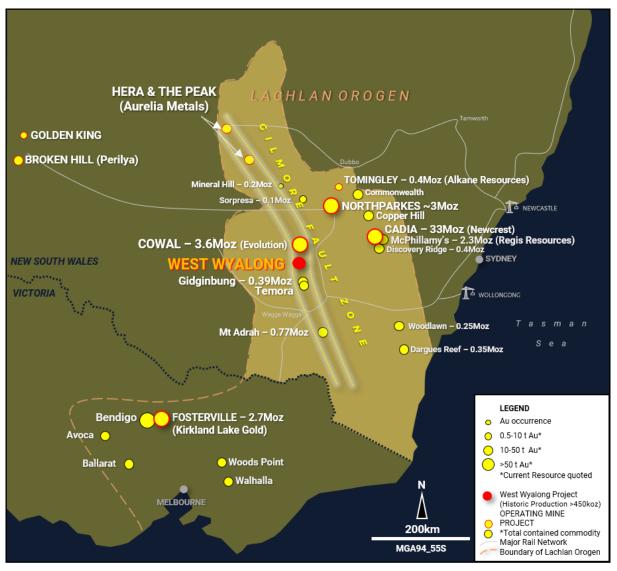


Figure 4 – Regional setting and location of the West Wyalong Gold Project in relation to other gold projects in New South Wales and Victoria (map taken from Saturn ASX announcement on 28 April 2020 where full references are provided).



Appendix 4:

JORC Code, 2012 Edition – Table 1 – Apollo Hill Exploration Area

Section 1 Sampling Techniques and Data (Criteria in this section apply to the Apollo Hill, Apollo Hill Regional, Apollo Hill Hanging-wall and Ra and Tefnut exploration areas all succeeding sections).

Table II Extract of JORC Code 2012 Table 1

Criteria	JORC Code Explanation	Commentary
Sampling techniques	Nature and quality of sampling (e.g. cut channels, random chips, or specific specialized industry standard measurement tools appropriate to the minerals under investigation, such as down hole gamma sondes, or handheld XRF instruments, etc.). These examples should not be taken as limiting the broad meaning of sampling. Include reference to measures taken to ensure sample representivity and the appropriate calibration of any measurement tools or systems used. Aspects of the determination of mineralization that are Material to the Public Report. In cases where 'industry standard' work has been done this would be relatively simple (e.g. 'reverse circulation drilling was used to obtain 1m samples from which 3 kg was pulverized to produce a 30 g charge for fire assay'). In other cases more explanation may be required, such as where there is coarse gold that has inherent sampling problems. Unusual commodities or mineralization types (e.g. submarine nodules) may warrant disclosure of detailed information.	Measures taken to ensure the representivity of RC and AC sampling include close supervision by geologists, use of appropriate sub-sampling methods, routine cleaning of splitters and cyclones, and AC/RC rigs with sufficient capacity to provide generally dry, reasonable recovery samples. Information available to demonstrate sample representivity includes AC/RC sample weights, sample recovery, sample consistency, field duplicates, standards and blanks. AC holes were sampled over 4m intervals using a cone-splitter mounted to the AC drill rig. RC holes were sampled over 1m intervals using a cone-splitter mounted to the RC drill rig. AC/RC samples were analyzed by ALS in both Kalgoorlie and Perth and SGS in Kalgoorlie. At the laboratories, the samples were oven dried and crushed to 90% passing 2 mm, and pulverized to 95% passing 106 microns, with analysis by 50 g fire assay. AC/RC samples were generally taken at 1 m interval but if composited were composited to 4 m to produce a 3 kg representative sample to be submitted to the laboratory. If the 4 m composite sample was anomalous (Au>0.16 g/t), the original 1 m samples were retrieved and submitted to the laboratory. In general, the expected mineralized zones are all sampled using 1 m intervals. Diamond core was drilled HQ3 and NQ2 dependent on weathering profile and ground conditions. The core was cut in half using a Corewise diamond saw at the ALS laboratory in Perth, where both half and full core were submitted for analysis. Half and full core samples were taken with a diamond saw, generally on 1 m intervals, dependent on geological boundaries where appropriate (lengths ranging from a minimum 0.3 m to a maximum of 1.2 m). Whole core samples were taken within the zones of mineralization to account for coarse grained nature of the gold. Sampling was undertaken using Saturn Metals Limited (STN) sampling and QAQC procedures in line with industry best practice, which includes the submission of standards, blanks and duplicates at regular intervals within each submission,
Drilling techniques	Drill type (e.g. core, reverse circulation, open-hole hammer, rotary air blast, auger, Bangka, sonic, etc) and details (e.g. core diameter, triple or standard tube, depth of diamond tails, face-sampling bit or other type, whether core is oriented and if so, by what method, etc.).	Standard AC diameters and bits were used. Reverse Circulation drilling used either a 4.5 inch or 5.5 inch face-sampling bit. Diamond core was HQ3 of NQ2 diameter core. All RC drillholes were surveyed by Gyro, every 30 m down hole. All core was oriented using a Reflex orientation tool, which was recorded at the drill site, and all core pieced back together and orientated at the STN core yard at Apollo Hill.
Drill sample recovery	Method of recording and assessing core and chip sample recoveries and results assessed.	RC sample recovery was visually estimated by volume for each 1 m bulk sample bag and recorded digitally in



Criteria	JORC Code Explanation	Commentary
	Measures taken to maximise sample recovery and ensure representative nature of the samples.	the sample database. Very little variation was observed.
	Whether a relationship exists between sample recovery and grade and whether sample bias may have occurred due to preferential loss/gain of fine/coarse material.	Measures taken to maximize recovery for AC/RC drilling included use of face sampling bits and drilling rigs of sufficient capacity to provide generally dry, high recovery samples. RC sample weights indicate an average recovery of 85% to 95% and were dry.
		The cone splitter was regularly cleaned with compressed air at the completion of each rod. The RC Drilling was completed using auxiliary compressors and boosters to keep the hole dry and ensure the sample was lifted to the sampling equipment as efficiently as possible. The cyclone and cone splitter were kept dry and clean, with the cyclone cleaned after each drillhole and the splitter cleaned after each rod to minimize down-hole or cross-hole contamination. The 3 kg calico bag samples representing 1 m were taken directly from the cyclone and packaged for freight to Kalgoorlie. The calico represents both fine and coarse material from the drill rig. Diamond core recovery was measured and recorded for each drill run. The core was physically measured by tape and recorded for each run. Core recovery was recorded as percentage recovered. All data was loaded into the STN database. Diamond drilling utilized drilling additives and muds to ensure the hole was conditioned to maximize recoveries and sample quality. There was no observable relationship between hole-types observed at this stage. There was no significant loss of core reported in the mineralized parts of the diamond drillholes to date.
Logging	Whether core and chip samples have been geologically and geotechnically logged to a level of detail to support appropriate Mineral Resource estimation, mining studies and metallurgical studies. Whether logging is qualitative or quantitative in nature. Core (or costean, channel, etc) photography. The total length and percentage of the relevant intersections logged.	standard methods, including depth, colour, lithology, alteration, sulphide and visible gold mineralization and weathering. AC bottom of holes or interesting geology chip trays are retained.
Sub-sampling techniques and sample preparation	If core, whether cut or sawn and whether quarter, half or all core taken. If non-core, whether riffled, tube sampled, rotary split, etc. and whether sampled wet or dry. For all sample types, the nature, quality and appropriateness of the sample preparation technique. Quality control procedures adopted for all sub- sampling stages to maximise representivity of samples. Measures taken to ensure that the sampling is representative of the in-situ material collected, including for instance results for field duplicate/second-half sampling. Whether sample sizes are appropriate to the grain size of the material being sampled.	



Criteria	JORC Code Explanation	Commentary
		sufficiently representative sub-samples for the current interpretation.
Quality of assay data and laboratory tests	The nature, quality and appropriateness of the assaying and laboratory procedures used and whether the technique is considered partial or total. For geophysical tools, spectrometers, handheld XRF instruments, etc., the parameters used in determining the analysis including instrument make and model, reading times, calibrations factors applied and their derivation, etc. Nature of quality control procedures adopted (e.g. standards, blanks, duplicates, external laboratory checks) and whether acceptable levels of accuracy (i.e. lack of bias) and precision have been established.	Sampling included field duplicates, blind reference standards, field blanks and inter-laboratory checks to confirm assay precision and accuracy with sufficient confidence for the current results, at a rate of 5%. Samples were submitted to ALS in Kalgoorlie and Perth and SGS in Kalgoorlie where they were prepared, processed and analyzed via 50 g charge fire assay.
Verification of sampling and assaying	The verification of significant intersections by either independent or alternative company personnel. The use of twinned holes. Documentation of primary data, data entry procedures, data verification, data storage (physical and electronic) protocols. Discuss any adjustment to assay data.	No independent geologists were engaged to verify results. STN project geologists were supervised by the Company's Exploration Manager. No adjustments were made to any assays of data. Logs were recorded by field geologists on hard copy sampling sheets which were entered into spreadsheets for merging into a central SQL database. Laboratory assay files were merged directly into the database. The project geologists routinely validate data when loading into the database.
Location of data points	Accuracy and quality of surveys used to locate drillholes (collar and down-hole surveys), trenches, mine workings and other locations used in Mineral Resource estimation. Specification of the grid system used. Quality and adequacy of topographic control.	Collars are initially surveyed by hand-held GPS, utilizing GDA94, Zone 51. Final drillhole collars are all surveyed by DGPS by ABIMS & Goldfield Surveyors. All RC and diamond holes were down-hole surveyed using a gyroscopic survey tool. A topographic triangulation was generated from drillhole collar surveys and the close-spaced (50 m) aeromagnetic data.
Data spacing and distribution	Data spacing for reporting of Exploration Results. Whether the data spacing and distribution is sufficient to establish the degree of geological and grade continuity appropriate for the Mineral Resource and Ore Reserve estimation procedure(s) and classifications applied. Whether sample compositing has been applied.	Apollo Hill mineralization has been tested by generally 30 m spaced traverses of south- westerly inclined drillholes towards 225°. Across strike spacing is variable. Material within approximately 50 m of surface has been generally tested by 2 m to 30 m spaced holes, with deeper drilling ranging from locally 20 m to greater than 6 m spacing. Bobs has currently been drilled on a 200m-100m line spacing by 100m-50m drill spacing. The data spacing is sufficient to establish geological and grade continuity.
Orientation of data in relation to geological structure	Whether the orientation of sampling achieves unbiased sampling of possible structures and the extent to which this is known, considering the deposit type. If the relationship between the drilling orientation and the orientation of key mineralized structures is considered to have introduced a sampling bias, this should be assessed and reported if material.	Mineralized zones are interpreted to dip at an average of around 30° to 60° towards the northeast. Detailed orientations of all short-scale mineralized features have not yet been confidently established. The majority of the drillholes were inclined at around 60° to the southwest.
Sample security	The measures taken to ensure sample security.	Apollo Hill is in an isolated area, with little access by the general public. STN's field sampling was supervised by STN geologists. Sub-samples selected for assaying were collected in heavy-duty poly-woven bags which were immediately sealed. These bags were delivered to the assay laboratory by independent couriers, STN employees or contractors. Results of field duplicates, blanks and reference material, and the general consistency of results between sampling phases provide confidence in the general reliability of the drilling data.
Audits or reviews	The results of any audits or reviews of sampling techniques and data.	The Competent Person independently reviewed STN sample quality information and database validity. These reviews included consistency checks within



Criteria	JORC Code Explanation	Commentary
		and between database tables and comparison of assay entries with original source records for STN's drilling. These reviews showed no material discrepancies. The Competent Person considers that the Apollo Hill drilling data has been sufficiently verified to provide an adequate basis for the current reporting of exploration results.

Section 2 Reporting of Exploration Results (Criteria listed in the preceding section also apply to this section).

Criteria	JORC Code Explanation	Commentary
Mineral tenement and land tenure status	Type, reference name/number, location and ownership including agreements or material issues with third parties such as joint ventures, partnerships, overriding royalties, native title interests, historical sites, wilderness or national park and environmental settings. The security of the tenure held at the time of reporting along with any known impediments to obtaining a licence to operate in the area.	The Apollo Hill Project lies within Exploration License E39/1198, M31/486 and M39/296. These tenements are wholly owned by Saturn Metals Limited. These tenements, along with certain other tenure, are the subject of a 5% gross over-riding royalty (payable to HHM) on Apollo Hill gold production exceeding 1 Moz. M39/296 is the subject of a \$1/t royalty (payable to a group of parties) on any production. The tenements are in good standing and no known impediments exist. The bob's prospect sits in Apollo Hill Exploration License E39/1984.
Exploration done by other parties	Acknowledgment and appraisal of exploration by other parties.	AC, RC and diamond drilling by previous tenement holders provides around 44% of the estimation dataset. The data is primarily from RC and diamond drilling by Battle Mountain, Apex Minerals, Fimiston Mining, Hampton Hill, Homestake, MPI and Peel Mining.
Geology	Deposit type, geological setting and style of mineralization.	The Apollo Hill project comprises two deposits/trends: the main Apollo Hill deposit in the northwest of the project area, and the smaller Ra-Tefnut Deposits in the south. Gold mineralization is associated with quartz veins and carbonate-pyrite alteration along a steeply north-east dipping contact between felsic rocks to the west, and mafic dominated rocks to the east. The combined mineralized zones extend over a strike length of approximately 2.4 km and have been intersected by drilling to approximately 350 m vertical depth. The depth of complete oxidation averages around 4 m with depth to fresh rock averaging around 21 m. Gold mineralisation at Bob's is associated with sheared mafic rocks with quartz veining.
Drillhole Information	A summary of all information material to the understanding of the exploration results including a tabulation of the following information for all Material drillholes: easting and northing of the drillhole collar elevation or RL (Reduced Level – elevation above sea level in metres) of the drillhole collar dip and azimuth of the hole down hole length and interception depth hole length If the exclusion of this information is justified on the basis that the information is not Material and this exclusion does not detract from the understanding of the report, the Competent Person should clearly explain why this is the case.	Any relevant information material to the understanding of exploration results has been included within the body of the announcement or as appendices. No information has been excluded.
Data aggregation methods	In reporting Exploration Results, weighting averaging techniques, maximum and/or minimum grade truncations (eg cutting of high grades) and cut-off grades are usually Material and should be stated.	For exploration data, no top-cuts have been applied. All reported RC and diamond drill assay results have been length weighted (arithmetic length weighting). No metal equivalent values are used for reporting exploration results.



Criteria	JORC Code Explanation	Commentary
	Where aggregate intercepts incorporate short lengths of high-grade results and longer lengths of low-grade results, the procedure used for such aggregation should be stated and some typical examples of such aggregations should be shown in detail. The assumptions used for any reporting of metal equivalent values should be clearly stated.	
Relationship between mineralization widths and intercept lengths	These relationships are particularly important in the reporting of Exploration Results. If the geometry of the mineralization with respect to the drillhole angle is known, its nature should be reported. If it is not known and only the down hole lengths are reported, there should be a clear statement to this effect (eg 'down hole length, true width not known').	All drillhole intercepts are measured in downhole meters, with true widths estimated to be about 60% of the down-hole width. The orientation of the drilling has the potential introduce some sampling bias (positive or negative).
Diagrams	Appropriate maps and sections (with scales) and tabulations of intercepts should be included for any significant discovery being reported These should include, but not be limited to a plan view of drillhole collar locations and appropriate sectional views.	Refer to Figures and Tables within the body of the text.
Balanced reporting	Where comprehensive reporting of all Exploration Results is not practicable, representative reporting of both low and high grades and/or widths should be practiced to avoid misleading reporting of Exploration Results.	For any exploration results, all results are reported, no lower cut-off or top-cuts have been applied.
Other substantive exploration data	Other exploration data, if meaningful and material, should be reported including (but not limited to): geological observations; geophysical survey results; geochemical survey results; bulk samples – size and method of treatment; metallurgical test results; bulk density, groundwater, geotechnical and rock characteristics; potential deleterious or contaminating substances.	There is no other substantive exploration data.
Further work	The nature and scale of planned further work (e.g. tests for lateral extensions or depth extensions or large-scale step-out drilling). Diagrams clearly highlighting the areas of possible extensions, including the main geological interpretations and future drilling areas, provided this information is not commercially sensitive.	It is anticipated that further work will include infill and step out drilling and follow up RC drilling. This work will be designed to improve confidence in and test potential extensions to the current resource estimates/Bobs mineralisation.

