

THICK AND HIGHER-GRADE INTERCEPTS AT SURFACE – APOLLO HILL GOLD DEPOSIT

Saturn Metals Limited (ASX:STN) ("**Saturn**", "the **Company**") is pleased to announce remaining results from its 5,800m 120 hole Reverse Circulation (RC) grade control drilling program at Saturn's planned bulk sample pit location.

HIGHLIGHTS

Impressive Results

- Broad and higher grade, intersections at and near surface include:
 - 37m @ 2.02g/t Au from 1m including 12m @ 4.55g/t Au from 4m AHRC0906
 - 64m @ 1.06g/t Au from 0m including 18m @ 2.63g/t Au from 9m AHAC0931
 - 15m @ 2.45g/t Au from 0m including 7m @ 4.99 g/t Au from 0m AHAC0926
 - 36m @ 1.34g/t Au from 10m and 9m @ 1.50g/t Au from 58m AHAC0908
 - 33m @ 1.21g/t Au from 27m AHAC0953
 - **31m @ 1.14g/t Au** from 39m AHAC0932
 - 31m @ 1.10g/t Au from 0m AHRC0907
 - 15m @ 1.37g/t Au from 22m AHAC0934
- Drill results returned within the planned bulk sample pit area have:
 - Provided definition of some of the deposits higher grade architecture;
 - Highlighted the potential for a positive reconciliation between the current Mineral Resource Model and any new grade control model in this area of the deposit (potential for localised improvements in grade and tonnes);
 - Confirmed the target area as a suitable location for a low strip bulk sample pit;
 - Highlighted the potential for highly payable ores at surface across the deposit; and
 - Provided high confidence data for the implementation of the planned pilot heap leach and bulk sample pit operation.
- All assays have now been returned from the grade control program and results will ultimately be used in future upgrades to Apollo Hill's growing Mineral Resource (current published Mineral Resource of 76.6 Mt @ 0.6 g/t Au for 1,469,000 oz¹ – next upgrade due in mid-2023).
- A total of 134 significant results are listed in Appendix 1 from the 60 holes reported in this batch of assays.
- Results complement intersections reported in earlier Saturn ASX Announcements on 28 February 2023 (including 13m @ 2.53g/t Au from 53m AHAC0849) and 16 March 2023 (including 55m @ 2.12g/t Au from 0m AHRC0897).

¹ Details of the Mineral Resource which currently stands at 76.6 Mt @ 0.6 g/t Au for 1,469,000 oz Au and a breakdown by category are presented in Table 1a (page 4 of this document) along with the associated Competent Persons statement and details of the ASX announcement that this information was originally published in.

The simplified cross section in Figure 1 shows the reported drill intersections relative to the bulk sample pit design.

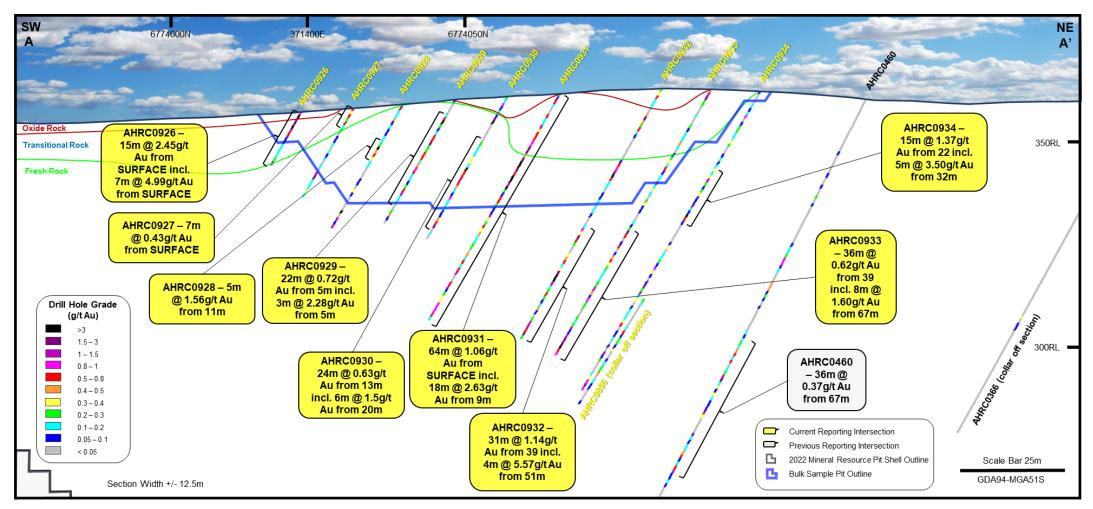


Figure 1 – Simplified geological cross section of recent results, relative to planned bulk sample pit shell and Apollo Hill Mineral Resource Shell.



Figure 2 shows a plan view of the drill program and new results relative to the planned bulk sample pit location.

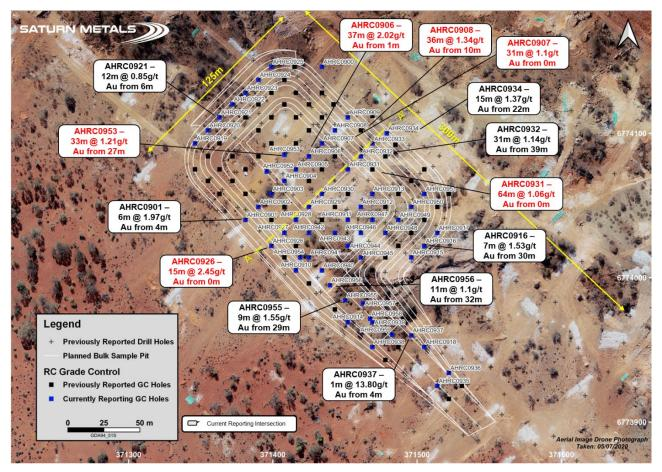


Figure 2 – Bulk sample pit grade control program in plan view, drill holes reported in this announcement in blue and previously reported drill holes in black.

Figure 3 shows the grade control program and bulk sample pit location relative to Apollo Hill's full development project and Mineral Resource shell. The information from our pilot scale studies is providing leverage for our larger scale development activities.

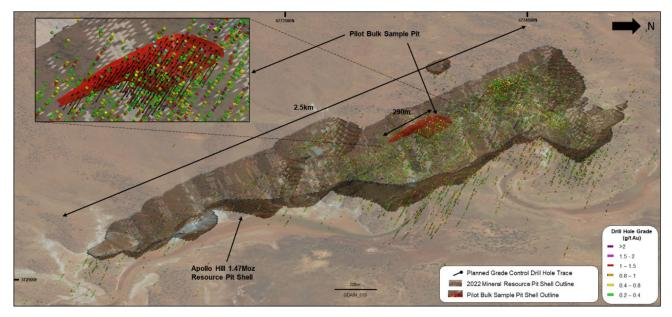


Figure 3 – Apollo Hill Bulk Sample Pit Design (red shell) with drilling data and grade control holes inside larger Mineral Resource pit shell (dark brown).



All results are listed in Appendix 1 and drill hole details are listed in Appendix 2.

Managing Director Ian Bamborough said: "Results confirm the potential for a significant amount of gold in a relatively small portion of the deposit. The high confidence data has provided an excellent foundation from which to move forward with the design of Saturn's planned pilot heap leach operation. Geological learnings from this more detailed look at the asset have been invaluable and are being applied to the greater Apollo Hill deposit to help guide our ongoing exploration and resource development activities."

This announcement has been approved for release by the Saturn Metals Limited Board of Directors.

IAN BAMBOROUGH Managing Director

For further information please contact:

Ian Bamborough Managing Director Saturn Metals Limited +61 (0)8 6234 1114 info@saturnmetals.com.au

Competent Persons Statement – Resource:

¹ The information for the Mineral Resource included in this report is extracted from the report entitled (Apollo Hill Gold Resource Upgraded To 1.47Moz) created on 2 May 2022 and is available to view on the Saturn Metals Limited website. Saturn Metals Limited confirms that it is not aware of any new information or data that materially affects the information included in the original market announcement and, in the case of estimates of Mineral Resources or Ore Reserves, that all material assumptions and technical parameters underpinning the estimates in the relevant market announcement continue to apply and have not materially changed. Saturn Metals Ltd confirms that the form and context in which the Competent Person's findings are presented have not been materially modified from the original market announcement.

Table 1 (a). May 2022 Mineral Resource Statement; 0.23 g/t Au cut-off by oxidation domain within a 1.2 revenue factor pit shell to represent reasonable prospects for eventual economic extraction.

Lower Cut-off			Measured Indicated		Inferred		MII Total						
Grade Au g/t	Oxidation state	Tonnes	Au	Au Metal	Tonnes	Au	Au Metal	Tonnes	Au	Au Metal	Tonnes	Au	Au Metal
		(Mtonnes)	(g/t)	(KOzs)	(Mtonnes)	(g/t)	(KOzs)	(Mtonnes)	(g/t)	(KOzs)	(Mtonnes)	(g/t)	(KOzs)
	Oxide	0	0	0	1.08	0.54	19	0.75	0.61	15	1.8	0.57	34
0.23	Transitional	0	0	0	8.3	0.58	155	3.1	0.61	61	11	0.59	216
0.23	Fresh	0	0	0	31	0.58	586	32	0.62	634	63	0.60	1,220
	Total	0	0	0	41	0.58	760	35	0.62	710	76	0.60	1,469

The model is reported above the 2022 nominal RF1.2 pit optimization shell (AH8A_2 MII HL) for RPEEE and 0.23 g/t Au lower cut-off grade for all material types. There is no known depletion by mining within the model area. Estimation is by LMIK for Apollo Hill ZONECODE=100 and 300 while Ra ZONECODE=200 and Tefnut (ZONECODE=400, 402) were estimated using ROK due to limited data. Grade field AU_FIN1. The model currently assumes a 5mE x 12.5mN x 5mRL SMU for selective open pit mining. Selectivity may vary with changed mining and processing scenarios. The final models are SMU models and incorporate internal dilution to the scale of the SMU. The models do not account for mining related edge dilution and ore loss. These parameters should be considered during the mining study as being dependent on grade control, equipment and mining configurations including drilling and blasting. Classification is according to JORC Code Mineral Resource categories. Totals may vary due to rounded figures.

Competent Persons Statement – Exploration:

The information in this report that relates to exploration targets and exploration results is based on information compiled by Phillip Stevenson, a Competent Person who is a Member of The Australian Institute of Mining and Metallurgy. Phillip Stevenson is a fulltime employee of the Company. Phillip Stevenson has sufficient experience that is relevant to the style of mineralisation and type of deposit under consideration and to the activity being undertaken to qualify as a Competent Person as defined in the 2012 Edition of the 'Australasian Code for Reporting of Exploration Results, Mineral Resources and Ore Reserves'. Phillip Stevenson consents to the inclusion in the report of the matters based on his information in the form and context in which it appears.

This document contains exploration results and historic exploration results as originally reported in fuller context in Saturn Metals Limited ASX Announcements, Quarterly Reports and Prospectus - as published on the Company's website. Saturn Metals Limited confirms that it is not aware of any new information or data that materially affects the information or results noted.



Appendix 1:

Significant RC Drill Results

	Down Hole		From
Hole Number	Width (m)	Grade	(m)
	5	0.23	20
AHRC0900	12	0.77	37
incl.	4	1.66	40
	5	0.55	60
	1	1.02	61
AHRC0901	6	1.97	4
incl.	3	3.23	4
AHRC0902	6	0.47	0
incl.	1	1.40	4
	5	0.60	9
incl.	1	1.16	9
AHRC0903	5	0.35	0
	2	1.08	19
AHRC0904	2	0.33	30
AHRC0905	12	0.84	0
incl.	4	1.42	0
	6	1.77	20
incl.	2	4.56	20
AHRC0906	37	2.02	1
incl.	12	4.55	12
	6	0.23	46
AHRC0907	31	1.10	0
incl.	9	2.04	22
incl.	1	10.45	24
	4	0.20	40
	4	1.14	53
AHRC0908	1	0.50	2
	36	1.34	10
incl.	15	1.62	18
	9	1.50	58
incl.	2	5.79	58
AHRC0909	12	0.37	0
	4	0.58	17
incl.	1	1.39	19
	26	0.77	25
incl.	7	1.80	30
	6	0.66	60
incl.	1	1.91	62
	5	0.53	76
AHRC0910	12	0.96	2
incl.	3	2.70	8
AHRC0911	8	0.24	8
	6	0.95	33
AHRC0912	13	0.28	1
	8	0.67	20
incl.	3	1.49	25
	1	2.16	35
	3	0.45	45
	1	1.09	7
AHRC0913	4	0.29	15
	5	0.30	43
	10	0.42	52
incl.	2	1.14	59
AHRC0914	4	0.52	8



	Down Hole		Erom
Hole Number	Width (m)	Grade	From (m)
	1	1.88	40
AHRC0915	3	0.92	52
incl.	1	2.25	54
	1	2.34	21
AHRC0916	7	1.53	30
incl.	1	3.23	30
AHRC0917	3	0.73	39
incl.	1	1.22	39
	3	1.41	10
AHRC0918	1	2.98	10
AHRC0919	9	0.25	10
AIIICOBIB	11	0.23	0
AHRC0920	1	3.34	5
AHRC0921	12	0.85	6
incl.	1	4.01	17
AHRC0922	11	0.56	13
incl.	2	1.20	14
AHRC0923	5	0.42	14
incl.	1	1.11	3
	4	0.73	18
incl.	1	2.40	20
	10	0.24	20
AHRC0924	7	0.47	5
incl.	1	1.26	11
Inci.	6	0.31	33
	4	0.75	42
incl.	2	1.29	42
AHRC0925	9	0.98	30
incl.	2	3.45	30
inoi.	2	1.85	49
incl.	1	2.78	49
inoi.	6	1.14	57
	1	3.66	57
AHRC0926	15	2.45	0
incl.	7	4.99	0
	7	0.43	0
AHRC0927	2	1.37	18
AHRC0928	5	1.56	11
incl.	1	6.21	12
	5	1.11	30
incl.	1	3.12	34
AHRC0929	22	0.72	5
incl.	3	2.28	5
	2	0.36	31
	8	0.85	0
AHRC0930	24	0.63	13
Incl.	6	1.50	20
AHRC0931	64	1.06	0
incl.	18	2.63	9
	12	0.42	0
AHRC0932	5	1.35	21
	31	1.14	39
incl.	4	5.57	51
	5	0.73	0
AHRC0933	23	0.21	10
	36	0.62	39
incl.	8	1.60	67
L			÷.



	Down Hole		From
Hole Number	Width (m)	Grade	(m)
	9	0.27	7
AHRC0934	15	1.37	22
incl.	5	3.50	32
inoi.	23	0.37	44
incl.	5	0.94	55
intoi.	11	0.51	74
	5	0.22	3
AHRC0935	8	0.89	13
incl.	5	1.35	16
AHRC0936	11	0.67	8
incl.	6	1.01	8
	5	0.63	24
incl.	2	1.34	27
	1	13.80	4
AHRC0937	5	1.80	23
incl.	1	8.42	26
AHRC0938	14	0.56	1
incl.	5	1.10	6
AHRC0939	11	0.54	6
incl.	4	1.17	11
	5	0.43	0
AHRC0940	8	0.99	14
	3	0.54	3
AHRC0941	7	2.09	18
	17	0.46	0
AHRC0942	1	1.84	31
	3	0.72	3
AHRC0943	1	2.68	18
/	3	0.43	29
AHRC0944	5	1.02	32
AHRC0945	4	0.56	53
AHRC0946	5	0.34	11
incl.	1	1.05	11
	6	0.38	22
	1	1.31	22
	6	1.28	39
incl.	1	4.68	43
	7	0.61	33
AHRC0947	6	0.23	46
	5	0.20	2
AHRC0948	6	1.00	18
incl.	3	1.90	18
	2	1.19	39
	6	0.47	52
incl.	1	2.38	54
AHRC0949	13	0.30	25
incl.	1	0.89	29
	2	0.61	52
	6	1.61	59
incl.	2	3.56	63
	13	0.24	1
AHRC0950	3	0.43	30
	4	0.57	69
AHRC0951	14	0.56	11
incl.	3	1.32	17
	3	0.46	39
	2	0.85	46
	9	0.27	75



Hole Number	Down Hole Width (m)	Grade	From (m)
AHRC0952	2	0.63	0
ANKC0952	16	0.34	6
incl.	4	0.77	14
	8	0.37	32
incl.	3	0.89	37
AHRC0953	18	0.40	0
incl.	6	0.64	0
	33	1.21	27
incl.	1	30.10	43
AHRC0954	2	0.23	10
	9	0.63	5
AHRC0955	2	1.78	8
AIIIC0900	2	0.52	21
	9	1.55	29
incl.	3	2.65	35
AHRC0956	11	0.38	3
incl.	1	1.40	7
	14	0.86	32
	11	1.10	32
AHRC0957	13	0.34	21
incl.	4	0.68	28
AHRC0958	4	0.26	0
AHRC0959	12	0.34	2
incl.	4	0.76	11



Appendix 2:

Completed and Reported RC Holes

Hole Number	Easting GDA94-Z51	Northing GDA94-Z51	RL (m)	Dip°	Azi°	Depth (m)
AHRC0900	371434	6774150	351	-60	225	65
AHRC0901	371381	6774047	350	-60	225	15
AHRC0902	371389	6774053	353	-60	225	20
AHRC0903	371403	6774065	347	-60	225	30
AHRC0904	371407	6774072	348	-60	225	35
AHRC0905	371421	6774081	353	-60	225	40
AHRC0906	371427	6774088	348	-60	225	52
AHRC0907	371439	6774098	357	-60	225	60
AHRC0908	371443	6774106	367	-60	225	70
AHRC0909	371453	6774114	351	-60	225	82
AHRC0910	371417	6774008	346	-60	225	15
AHRC0911	371450	6774046	373	-60	225	45
AHRC0912	371462	6774054	355	-60	225	52
AHRC0913	371475	6774063	350	-60	225	64
AHRC0914	371456	6773969	350	-60	225	15
AHRC0915	371492	6774017	363	-60	225	55
AHRC0916	371505	6774028	366	-60	225	40
AHRC0917	371513	6774036	365	-60	225	45
AHRC0918	371506	6773950	350	-60	225	25
AHRC0919	371347	6774097	349	-60	225	19
AHRC0920	371357	6774102	347	-60	225	15
AHRC0921	371366	6774111	355	-60	225	25
AHRC0922	371374	6774119	352	-60	225	35
AHRC0923	371381	6774133	352	-60	225	45
AHRC0924	371391	6774137	353	-60	225	55
AHRC0925	371396	6774148	350	-60	225	88
AHRC0926	371399	6774022	357	-60	225	15
AHRC0927	371408	6774031	358	-60	225	25
AHRC0928	371416	6774040	359	-60	225	35
AHRC0929	371425	6774049	360	-60	225	35
AHRC0930	371434	6774058	361	-60	225	40
AHRC0931	371443	6774067	362	-60	225	64
AHRC0932	371461	6774084	363	-60	225	70
AHRC0933	371469	6774093	363	-60	225	75
AHRC0934	371479	6774100	362	-60	225	85
AHRC0935	371514	6773928	362	-60	225	35
AHRC0936	371525	6773936	366	-60	225	40
AHRC0937	371498	6773959	367	-60	225	35
AHRC0938	371469	6773952	357	-60	225	15
AHRC0939	371471	6773969	352	-60	225	25
AHRC0940	371431	6774000	351	-70	225	25
AHRC0941	371425	6774011	350	-60	225	25
AHRC0942	371432	6774037	364	-60	225	35



Hole Number	Easting GDA94-Z51	Northing GDA94-Z51	RL (m)	Dip°	Azi°	Depth (m)
AHRC0943	371445	6774036	355	-60	225	35
AHRC0944	371461	6774022	368	-60	225	40
AHRC0945	371464	6774017	364	-60	225	60
AHRC0946	371460	6774033	367	-60	225	45
AHRC0947	371469	6774043	372	-60	225	55
AHRC0948	371478	6774038	356	-60	225	58
AHRC0949	371485	6774046	361	-60	225	65
AHRC0950	371497	6774054	376	-60	225	75
AHRC0951	371519	6774041	376	-60	225	85
AHRC0952	371398	6774073	360	-60	225	40
AHRC0953	371410	6774087	360	-60	225	60
AHRC0954	371419	6774014	359	-60	225	12
AHRC0955	371437	6773995	354	-90	150	35
AHRC0956	371446	6773984	361	-90	90	40
AHRC0957	371463	6773978	358	-90	170	32
AHRC0958	371468	6773972	355	-90	150	30
AHRC0959	371482	6773962	371	-90	0	26



Appendix 3:

Saturn Metals Project Areas

Apollo Hill (29.15°S and 121.68°E) is located approximately 60km south-east of Leonora in the heart of WA's goldfields region (Figure 4). The deposit and the Apollo Hill project are 100% owned by Saturn and are surrounded by good infrastructure and several significant gold deposits. The Apollo Hill Project has the potential to become a large tonnage, simple metallurgy, low strip open pit mining operation.

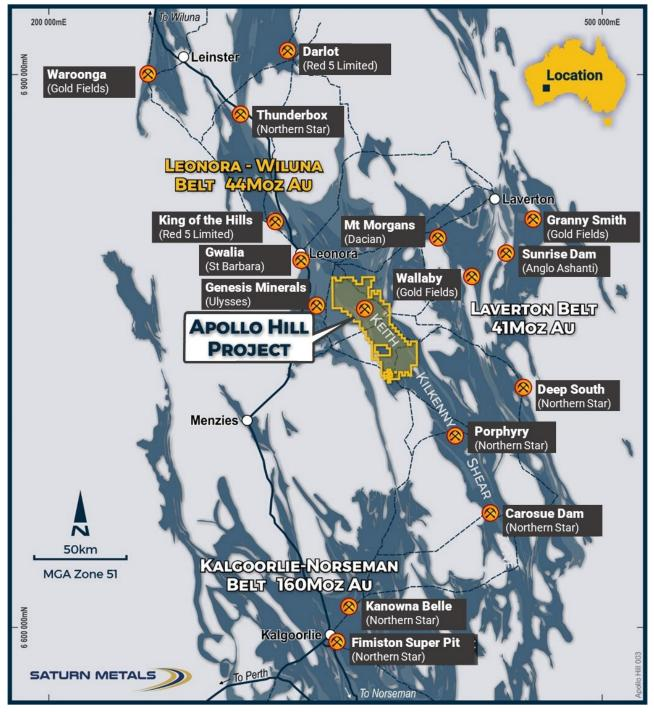


Figure 4 – Apollo Hill location, Saturn Metals' tenements and surrounding gold deposits, gold endowment and infrastructure.

In addition, Saturn has a second quality gold exploration project in Australia. The Company has an option to earn an 85% joint venture interest in the West Wyalong Project (Figure 5), which represents a high-grade vein opportunity on the highly gold prospective Gilmore suture within the famous Lachlan Fold belt of NSW.

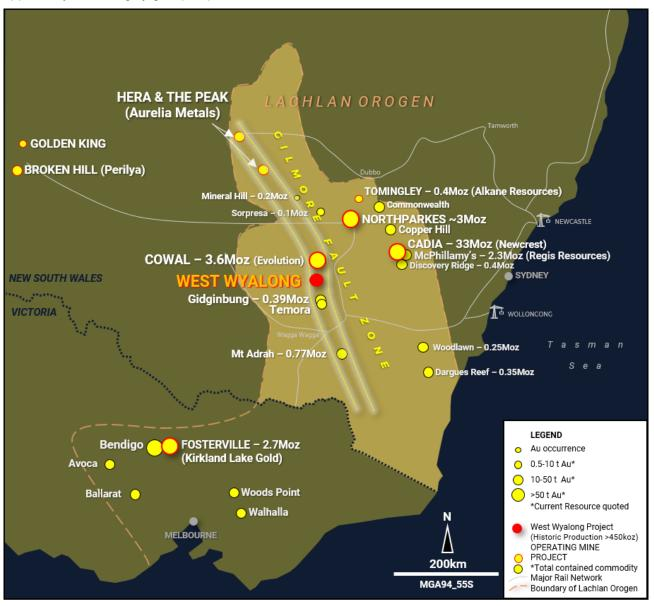


Figure 5 – Regional setting and location of the West Wyalong Gold Project in relation to other gold projects in New South Wales and Victoria (map taken from Saturn ASX announcement on 28 April 2020 where full references are provided).



Appendix 4:

JORC Code, 2012 Edition – Table 1 – Apollo Hill Exploration Area

Section 1 Sampling Techniques and Data

(Criteria in this section apply to the Apollo Hill, Apollo Hill Regional, Apollo Hill Hanging Wall and Ra and Tefnut exploration areas all succeeding sections).

Table II Extract of JORC Code 2012 Table 1

Criteria	JORC Code Explanation	Commentary
Sampling techniques	Nature and quality of sampling (e.g. cut channels, random chips, or specific specialized industry standard measurement tools appropriate to the minerals under investigation, such as down hole gamma sondes, or handheld XRF instruments, etc.). These examples should not be taken as limiting the broad meaning of sampling. Include reference to measures taken to ensure sample representivity and the appropriate calibration of any measurement tools or systems used. Aspects of the determination of mineralization that are Material to the Public Report. In cases where 'industry standard' work has been done this would be relatively simple (e.g. 'reverse circulation drilling was used to obtain 1m samples from which 3 kg was pulverized to produce a 30 g charge for fire assay'). In other cases more explanation may be required, such as where there is coarse gold that has inherent sampling problems. Unusual commodities or mineralization types (e.g. submarine nodules) may warrant disclosure of detailed information.	Measures taken to ensure the representivity of RC sampling include close supervision by geologists, use of appropriate sub-sampling methods, routine cleaning of splitters and cyclones, and RC rigs with sufficient capacity to provide generally dry, reasonable recovery samples. Information available to demonstrate sample representivity includes RC sample weights, sample recovery, sample consistency, field duplicates, standards and blanks. RC holes were sampled over 1m intervals using a conesplitter mounted to the RC drill rig. RC samples were analyzed by ALS Kalgoorlie. At the laboratories, the samples were oven dried and crushed to 90% passing 2 mm, and pulverized to 95% passing 106 microns, with analysis by 50 g fire assay. Diamond core was drilled HQ3 and NQ2 dependent on weathering profile and ground conditions. The core was cut in half using an Almonte diamond saw at Westernex in Kalgoorlie, where half core was submitted for analysis. Half core samples were taken with a diamond saw, generally on 1 m intervals, dependent on geological boundaries where appropriate (lengths ranging from a minimum 0.3 m to a maximum of 1.2 m). Sampling was undertaken using Saturn Metals Limited (STN) sampling and QAQC procedures in line with industry best practice, which includes the submission of standards, blanks. Duplicates were taken at regular intervals within each submission for RC and Diamond
Drilling techniques	Drill type (e.g. core, reverse circulation, open-hole hammer, rotary air blast, auger, Bangka, sonic, etc) and details (e.g. core diameter, triple or standard tube, depth of diamond tails, face-sampling bit or other type, whether core is oriented and if so, by what method, etc.).	samples. Reverse Circulation drilling used either a 4.5 inch or 5.5 inch face-sampling bit. Diamond core was HQ3 of NQ2 diameter core. All diamond and RC drillholes were surveyed by Gyro, every 30 m down hole. All core was oriented using a Reflex orientation tool, which was recorded at the drill site, and all core pieced back together and orientated at the STN core yard at Apollo Hill.
Drill sample recovery	Method of recording and assessing core and chip sample recoveries and results assessed. Measures taken to maximise sample recovery and ensure representative nature of the samples. Whether a relationship exists between sample recovery and grade and whether sample bias may have occurred due to preferential loss/gain of fine/coarse material.	RC sample recovery was visually estimated by volume for each 1 m bulk sample bag and recorded digitally in the sample database. Very little variation was observed. Measures taken to maximize recovery for RC drilling included use of face sampling bits and drilling rigs of sufficient capacity to provide generally dry, high recovery samples. RC sample weights indicate an average recovery of 85% to 95% and were dry. The cone splitter was regularly cleaned with compressed air at the completion of each rod. The RC Drilling was completed using auxiliary compressors and boosters to keep the hole dry and ensure the sample was lifted to the sampling equipment as efficiently as possible. The cyclone and cone splitter were kept dry and clean, with the cyclone cleaned after each drillhole and the splitter cleaned after each rod to minimize down-hole or cross-hole contamination. The 3 kg calico bag samples representing 1 m were taken directly from the cyclone and packaged for freight to Kalgoorlie. The calico represents both fine and coarse material from the drill rig.



Criteria	JORC Code Explanation	Commentary
		Diamond core recovery was measured and recorded for each drill run. The core was physically measured by tape and recorded for each run. Core recovery was recorded as percentage recovered. All data was loaded into the STN database. Diamond drilling utilized drilling additives and muds to ensure the hole was conditioned to maximize recoveries and sample quality. There was no observable relationship between recovery and grade, or preferential bias between hole-types observed at this stage. There was no significant loss of core reported in the
Logging	Whether core and chip samples have been geologically and geotechnically logged to a level of detail to support appropriate Mineral Resource estimation, mining studies and metallurgical studies. Whether logging is qualitative or quantitative in nature. Core (or costean, channel, etc) photography. The total length and percentage of the relevant intersections logged.	The logging is qualitative in nature and of sufficient detail
Sub-sampling techniques and sample preparation	If core, whether cut or sawn and whether quarter, half or all core taken. If non-core, whether riffled, tube sampled, rotary split, etc. and whether sampled wet or dry. For all sample types, the nature, quality and appropriateness of the sample preparation technique. Quality control procedures adopted for all sub-sampling stages to maximise representivity of samples. Measures taken to ensure that the sampling is representative of the in-situ material collected, including for instance results for field duplicate/second-half sampling. Whether sample sizes are appropriate to the grain size of the material being sampled.	RC holes were sampled over 1 m intervals by cone- splitting. RC sampling was closely supervised by field geologists and included appropriate sampling methods, routine cleaning of splitters and cyclones, and rigs with sufficient capacity to provide generally dry, high recovery RC samples. Sample quality monitoring included weighing RC samples and field duplicates. Half core was sent for assay for the entire hole. Assay samples were crushed to 90% passing 2 mm, and pulverized to 95% passing 75 microns, with fire assay of 50 g sub-samples. Assay quality monitoring included reference standards and inter-laboratory checks assays. Duplicate RC and core samples were collected every 20 samples, and certified reference material and blank material was inserted every 40 samples of all drilling types. The project is at an early stage of evaluation and the suitability of sub-sampling methods and sub- sample sizes for all sampling groups has not been comprehensively established. The available data suggests that sampling procedures provide sufficiently representative sub-samples for the current interpretation.
Quality of assay data and laboratory tests Verification of	and laboratory procedures used and whether the technique is considered partial or total. For geophysical tools, spectrometers, handheld XRF instruments, etc., the parameters used in determining the analysis including instrument make and model, reading times, calibrations factors applied and their derivation, etc. Nature of quality control procedures adopted (e.g. standards, blanks, duplicates, external laboratory checks) and whether acceptable levels of accuracy (i.e. lack of bias) and precision have been established. The verification of significant intersections by either	No independent geologists were engaged to verify
sampling and assaying	independent or alternative company personnel. The use of twinned holes. Documentation of primary data, data entry procedures, data verification, data storage (physical and electronic) protocols. Discuss any adjustment to assay data.	results. STN geologists were supervised by the Company's Exploration Manager. No adjustments were made to any assays of data. Logs were recorded by field geologists on hard copy sampling sheets which were entered into spreadsheets for merging into a central SQL database. Laboratory assay files were merged directly into the database. The project geologists routinely validate data when loading into the database.
Location of data points	Accuracy and quality of surveys used to locate drillholes (collar and down-hole surveys), trenches, mine workings and other locations used in Mineral Resource estimation. Specification of the grid system used. Quality and adequacy of topographic control.	Collars are initially surveyed by hand-held GPS, utilizing GDA94, Zone 51. For resource holes final drillhole collars are all surveyed by DGPS by ABIMS & Goldfield Surveyors. All RC and diamond holes were down-hole surveyed using a gyroscopic survey tool.



Criteria	JORC Code Explanation	Commentary
		A topographic triangulation was generated from drillhole collar surveys and the close-spaced (50 m) aeromagnetic data.
Data spacing and distribution	Data spacing for reporting of Exploration Results. Whether the data spacing and distribution is sufficient to establish the degree of geological and grade continuity appropriate for the Mineral Resource and Ore Reserve estimation procedure(s) and classifications applied. Whether sample compositing has been applied.	Apollo Hill mineralization has been tested by generally 30 m spaced traverses of south- westerly inclined drillholes towards 225°. Across strike spacing is variable. Material within approximately 50 m of surface has been generally tested by 2 m to 30 m spaced holes, with deeper drilling ranging from locally 20 m to greater than 6 m spacing. The data spacing is sufficient to establish geological and grade continuity.
Orientation of data in relation to geological structure	Whether the orientation of sampling achieves unbiased sampling of possible structures and the extent to which this is known, considering the deposit type. If the relationship between the drilling orientation and the orientation of key mineralized structures is considered to have introduced a sampling bias, this should be assessed and reported if material.	Mineralized zones are interpreted to dip at an average of around 30° to 60° towards the northeast. Detailed orientations of all short-scale mineralized features have not yet been confidently established. The majority of the drillholes were inclined at around 60° to the southwest.
Sample security	The measures taken to ensure sample security.	Apollo Hill is in an isolated area, with little access by the general public. STN's field sampling was supervised by STN geologists. Sub-samples selected for assaying were collected in heavy-duty poly-woven bags which were immediately sealed. These bags were delivered to the assay laboratory by independent couriers, STN employees or contractors. Results of field duplicates, blanks and reference material, and the general consistency of results between sampling phases provide confidence in the general reliability of the drilling data.
Audits or reviews	The results of any audits or reviews of sampling techniques and data.	The Competent Person independently reviewed STN sample quality information and database validity. These reviews included consistency checks within and between database tables and comparison of assay entries with original source records for STN's drilling. These reviews showed no material discrepancies. The Competent Person considers that the Apollo Hill drilling data has been sufficiently verified to provide an adequate basis for the current reporting of exploration results.



Section 2 Reporting of Exploration Results (Criteria listed in the preceding section also apply to this section).

Criteria	JORC Code Explanation	Commentary
Mineral tenement and land tenure status	Type, reference name/number, location and ownership including agreements or material issues with third parties such as joint ventures, partnerships, overriding royalties, native title interests, historical sites, wilderness or national park and environmental settings. The security of the tenure held at the time of reporting along with any known impediments to obtaining a licence to operate in the area.	The Apollo Hill Project lies within Exploration License E39/1198, M31/486 and M39/296. These tenements are wholly owned by Saturn Metals Limited. These tenements, along with certain other tenure, are the subject of a 5% gross over-riding royalty (payable to HHM) on Apollo Hill gold production exceeding 1 Moz. M39/296 is the subject of a \$1/t royalty (payable to a group of parties) on any production. The tenements are in good standing and no known impediments exist.
Exploration done by other parties	Acknowledgment and appraisal of exploration by other parties.	AC, RC and diamond drilling by previous tenement holders provides around 44% of the estimation dataset. The data is primarily from RC and diamond drilling by Battle Mountain, Apex Minerals, Fimiston Mining, Hampton Hill, Homestake, MPI and Peel Mining.
Geology	Deposit type, geological setting, and style of mineralization.	The Apollo Hill project comprises two deposits/trends: the main Apollo Hill deposit in the northwest of the project area, and the smaller Ra-Tefnut Deposits in the south. Gold mineralization is associated with quartz veins and carbonate-pyrite alteration along a steeply north-east dipping contact between felsic rocks to the west, and mafic dominated rocks to the east. The combined mineralized zones extend over a strike length of approximately 2.4 km and have been intersected by drilling to approximately 350 m vertical depth. The depth of complete oxidation averages around 4 m with depth to fresh rock averaging around 21 m.
Drillhole Information	A summary of all information material to the understanding of the exploration results including a tabulation of the following information for all Material drillholes: easting and northing of the drillhole collar elevation or RL (Reduced Level – elevation above sea level in metres) of the drillhole collar dip and azimuth of the hole down hole length and interception depth hole length If the exclusion of this information is justified on the basis that the information is not Material and this exclusion does not detract from the understanding of the report, the Competent Person should clearly explain why this is the case.	Any relevant information material to the understanding of exploration results has been included within the body of the announcement or as appendices. No information has been excluded.
Data aggregation methods	In reporting Exploration Results, weighting averaging techniques, maximum and/or minimum grade truncations (eg cutting of high grades) and cut-off grades are usually Material and should be stated. Where aggregate intercepts incorporate short lengths of high-grade results and longer lengths of low-grade results, the procedure used for such aggregation should be stated and some typical examples of such aggregations should be shown in detail. The assumptions used for any reporting of metal equivalent values should be clearly stated.	For exploration data, no top-cuts have been applied. All reported RC and diamond drill assay results have been length weighted (arithmetic length weighting). No metal equivalent values are used for reporting exploration results.
Relationship between mineralization widths and intercept lengths	These relationships are particularly important in the reporting of Exploration Results. If the geometry of the mineralization with respect to the drillhole angle is known, its nature should be reported. If it is not known and only the down hole lengths are reported, there should be a clear statement to this effect (eg 'down hole length, true width not known').	All drillhole intercepts are measured in downhole meters, with true widths estimated to be about 60% of the down- hole width. The orientation of the drilling has the potential to introduce some sampling bias (positive or negative).
Diagrams	Appropriate maps and sections (with scales) and tabulations of intercepts should be included for any significant discovery being reported These should include, but not be limited to a plan view of drillhole collar locations and appropriate sectional views.	Refer to Figures and Tables within the body of the text.
Balanced reporting	Where comprehensive reporting of all Exploration Results is not practicable, representative reporting of both low and	For any exploration results, all results are reported, no lower cut-off or top-cuts have been applied.

Criteria	JORC Code Explanation	Commentary
	high grades and/or widths should be practiced to avoid misleading reporting of Exploration Results.	
Other substantive exploration data	Other exploration data, if meaningful and material, should be reported including (but not limited to): geological observations; geophysical survey results; geochemical survey results; bulk samples – size and method of treatment; metallurgical test results; bulk density, groundwater, geotechnical and rock characteristics; potential deleterious or contaminating substances.	
Further work	The nature and scale of planned further work (e.g. tests for lateral extensions or depth extensions or large-scale step-out drilling). Diagrams clearly highlighting the areas of possible extensions, including the main geological interpretations and future drilling areas, provided this information is not commercially sensitive.	out drilling and follow up RC drilling. This work will be designed to improve confidence in and test potential

